


Bayside Local Environmental Plan 2021

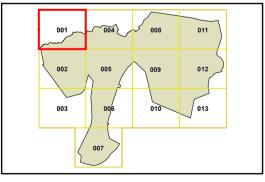
Floor Space Ratio Map - Sheet FSR_001

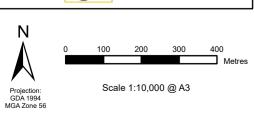
Maximum Floor Space Ratio (n:1)



Cadastre

Cadastre 01/08/2023 © Spatial Services





Map Identification Number: 0500_COM_FSR_001_010_20230801

