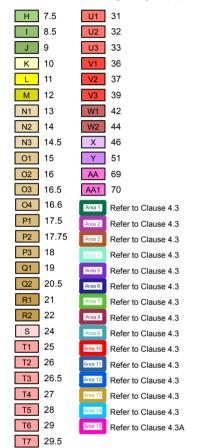


Bayside Local Environmental Plan 2021

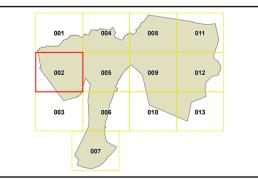
Height of Buildings Map - Sheet HOB_002

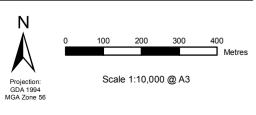
Maximum Building Height (m)



Cadastre

Base Data 01/03/2021 © Spatial Services





Map Identification Number: 0500_COM_HOB_002_010_20210301

