


Burwood Local Environmental Plan 2012

Height of Buildings Map

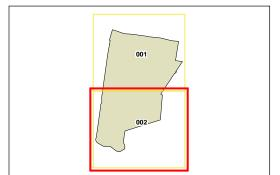
- Sheet HOB_002

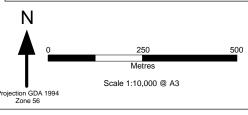


Refer to Clause 4.3A

Cadastre

Cadastre 17/06/2016 © Burwood Council





Map Identification Number: 1300_COM_HOB_002_010_20160617

