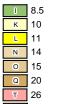


Burwood Local Environmental Plan 2012

Height of Buildings Map

- Sheet HOB_002

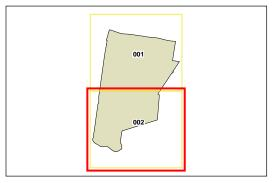
Maximum Building Height (m)

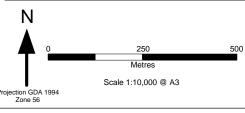


Refer to Clause 4.3A

Cadastre

Cadastre 05/12/2016 © Burwood Council





Map Identification Number: 1300_COM_HOB_002_010_20161205

