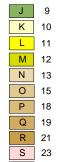


Height of Buildings Map - Sheet HOB_008

Maximum Building Height (m)



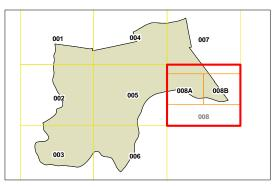
T 28 U 30

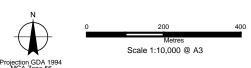
35

X 45 Z 55 AA 60

Cadastre

Cadastre 01/09/2006 © Land and Property Information (LPI)
Addendum Data 01/12/2014 © Hurstville City Council





Map identification number: 4150_COM_HOB_008_010_20141210

