
## **Inner West Local Environmental** Plan 2022 Floor Space Ratio Map -Sheet FSR 007 Maximum Floor Space Ratio (n:1) D 0.5 T3 2.1 F 0.6 T4 2.15 H 0.7 T5 2.2 I 0.75 T6 2.3 J 0.8 T7 2.4 K 0.85 U1 2.5 L 0.9 U2 2.6 M 0.95 U3 2.7

## 0 1.1 V1 3 P 1.2 V2 3.1











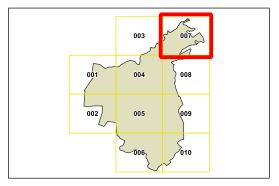


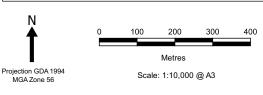






Cadastre Cadastre 14/04/2022 © Spatial Services





Map identification number:

4170\_COM\_FSR\_007\_010\_20220414

