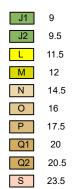


Ku-ring-gai Local Environmental Plan 2015

Height of Buildings Map - Sheet HOB_014

Maximum Building Height (m)



T1 26.5 T2 29.5 U1 31.5

U2 32.5 U3 34.5

V1 36.5 V2 38.5

V3 39.5

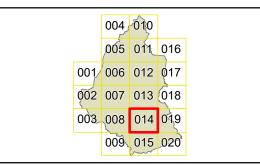
Alea

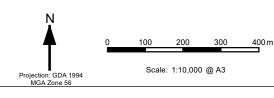
Maximum Building Height m(RL)

RL6 100+

Cadastre

Cadastre 20/02/2023 © Spatial Services





Map Identification Number: 4500_COM_HOB_014_010_20230220

